

MCPB Item No. Date: 10-08-15

Silver Spring Retirement Residence, Preliminary Forest Conservation Plan, S-2882

 Amy Lindsey, Planner Coordinator, Area 2 Division, amy.lindsey@montgomeryplanning.org, 301.495.2189

 Image: Mailto: Area 2 Division, krea 2 Division, kreatery, anning.org, 301.495.4650

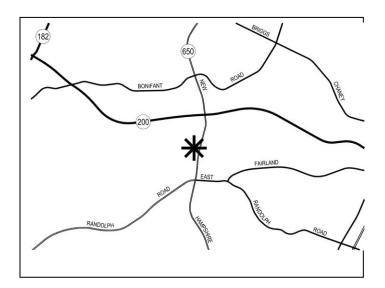
 Image: Mailto: Area 2 Division, glenn.kreatery, amy.lindsey@montgomeryplanning.org, 301.495.4650

 Image: Mailto: Area 2 Division, glenn.kreatery@montgomeryplanning.org, 301.495.4653

Completed: 09/25/15

Description

- Preliminary Forest Conservation Plan associated with the Special Exception for the construction of a retirement residence;
- 13716 New Hampshire Avenue, Silver Spring, Maryland;
- 4.46 acres zoned R-200;
- 1997 White Oak Master Plan;
- Applicant: Hawthorne Development LLC;
- Filing date: December 29, 2014.



Summary

There is no forest or environmental features on-site. The Applicant proposes to:

- Pay fee-in-lieu to meet forest conservation planting requirements.
- Remove 2 trees that require a variance, per Section 22A-12(b)(3).
- Pursuant to Chapter 22A of the County Code, the Board's actions on Forest Conservation Plans are regulatory and binding.

Staff recommends approval with conditions.

Conditions of Approval

- 1. The Applicant must submit a Final Forest Conservation Plan consistent with the approved Preliminary Forest Conservation Plan at the time of Preliminary Plan.
- 2. The Final Forest Conservation Plan must include six 3-inch caliper native shade trees as mitigation plantings for the loss of trees requiring a variance.
- 3. The Applicant must submit fee-in-lieu payment for the 0.67-acre planting requirement prior to any demolition, clearing or grading.

Project Description

Hawthorne Development LLC is proposing to construct a domiciliary care home with 148 suites. The site is currently with a single-family home and associated structures.



Site Description

The site is a relatively flat property with no environmental features. There are hedgerows of mature trees separating this property from ones to the north and south, but no areas qualify as forest. There is one tree greater than 30" DBH on site.

ANALYSIS

Environmental Guidelines

Staff approved a Natural Resource Inventory/Forest Stand Delineation (NRI/FSD #420150440) on October 31, 2014. The site lies in both the Paint Branch and Northwest Branch watersheds, but outside any Special Protection Areas. There are no forest, streams, wetlands, floodplains, or environmental buffers on the site. The proposed project is in compliance with the *Environmental Guidelines*.



Forest Conservation

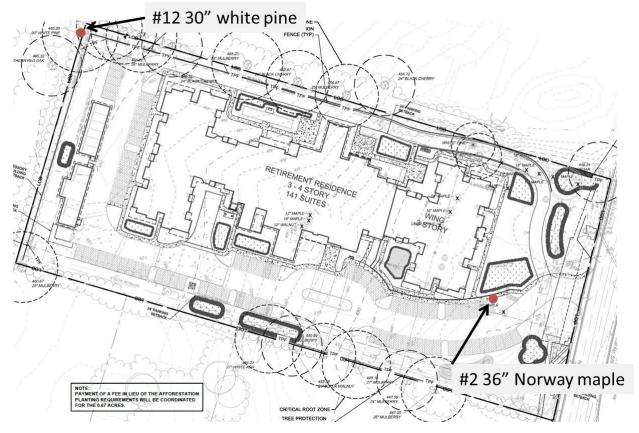
The site is subject to the Montgomery County Forest Conservation Law (Chapter 22A of the County Code) and the Applicant has submitted a Preliminary Forest Conservation Plan (Attachment 1) in conjunction with the Special Exception. The Preliminary Forest Conservation Plan is consistent with the updated Special Exception request. There is no forest on site and a 0.67-acre planting requirement. The Applicant proposes to meet this requirement through payment of fee-in-lieu. Staff agrees that this is appropriate, as there are no priority reforestation areas or adjoining forest, and the landuse is institutional.

Forest Conservation Variance

Section 22A-12(b) (3) of Forest Conservation Law provides criteria that identify certain individual trees as high priority for retention and protection. Any impact to these trees, including removal or disturbance within the tree's critical root zone (CRZ) requires a variance. An applicant for a variance must provide certain written information in support of the required findings in accordance with Section 22A-21 of the County Forest Conservation Law. The law requires a variance to impact trees that: measure 30 inches or greater diameter at breast height (DBH); are part of a historic site or designated with a historic structure; are designated as national, State, or County champion trees; are at least 75 percent of the diameter of the current State champion tree of that species; or trees, shrubs, or plants that are designated as Federal or State rare, threatened, or endangered species.

The Applicant submitted a variance request on 12/19/2014 and a revised variance request on 4/29/2015 for the impacts to trees (Attachment 2). The proposed layout will remove two trees that are considered high priority for retention under Section 22A-12 (b) (3) of the County Forest Conservation Law.

Variance Tree Locations



Variance Tree Table

Tree No.	Species	Diameter	Field Condition	Disposition	CRZ Area (SF)	CRZ Impacts (SF)	CRZ Impacts (%)
2	Norway Maple	36"	Good, Some Scarring	Poor Form as Specimen and Scarring are not Desireable	9,161	9,161	100
12	White Pine	30"	Good	Unable to save due to grading constraints	6,632	2,031	30

Unwarranted Hardship for Variance Tree Impacts - Per Section 22A-21, a variance may only be granted if the Planning Board finds that leaving the requested trees in an undisturbed state will result in unwarranted hardship. The variance is necessary because of the location of the trees and the need for adequate fire access. To the extent practicable, the proposed development

has minimized disturbance with the use of retaining walls to limit grading. The height of the building has been maximized, so it is not possible for the development to grow vertically instead of horizontally. The development of this property with a retirement residence of this size requires a limit of disturbance (LOD) that extends to the property line in all directions.

1. Granting the variance will not confer on the applicant a special privilege that would be denied to other applicants.

Granting this variance will not confer a special privilege on the Applicant as disturbance of the specified trees is due to the location of the trees and the need to provide adequate fire access. Tree #2 36" Norway maple is located close to the existing singlefamily house and would be significantly disturbed by the demolition of the house and any redevelopment of the property would require removal of the tree. Tree #12 30" white pine is just off-site and impacted by the fire access turnaround. This turnaround is required to allow fire and rescue vehicles to safely access all sides of the property.

2. The need for the variance is not based on conditions or circumstances which are the result of the actions by the applicant.

The requested variance is not based on conditions or circumstances that are the result of actions by the Applicant. It is based on the locations of the trees and the minimum disturbance required to develop the Property with a retirement residence of this scale. Tree #2 36" Norway maple is located adjacent to the existing single-family house and would be impacted by the demolition of the existing structure. Tree #12 30" white pine is proposed for disturbance by the fire access turnaround. There is no way to remove this disturbance without significantly altering the proposed development program.

3. The need for the variance is not based on a condition relating to land or building use, either permitted or non-conforming, on a neighboring property.

The requested variance is a result of the location of trees on the property impacted by the proposed layout of the retirement residence on the Property and not a result of land or building use on a neighboring property.

4. Granting the variance will not violate State water quality standards or cause measurable degradation in water quality.

The proposed development does not impact environmental buffers and provides mitigation plantings for trees the size and function of the trees lost. The requested variance will not violate State water quality standards or cause a measurable degradation in water quality.

Mitigation for Trees Subject to the Variance Provisions

The Applicant is requesting a variance to remove two trees. The Applicant will plant six, 3-inch caliper, native shade trees as part of the Final Forest Conservation Plan mitigating for the removal of these two trees.

County Arborist's Recommendation on the Variance

In accordance with Montgomery County Code Section 22A-21(c), the Planning Department is required to refer a copy of the variance request to the County Arborist in the Montgomery County Department of Environmental Protection for a recommendation prior to acting on the request. The County Arborist has reviewed the variance request and recommended approval (Attachment 3).

Variance Recommendation

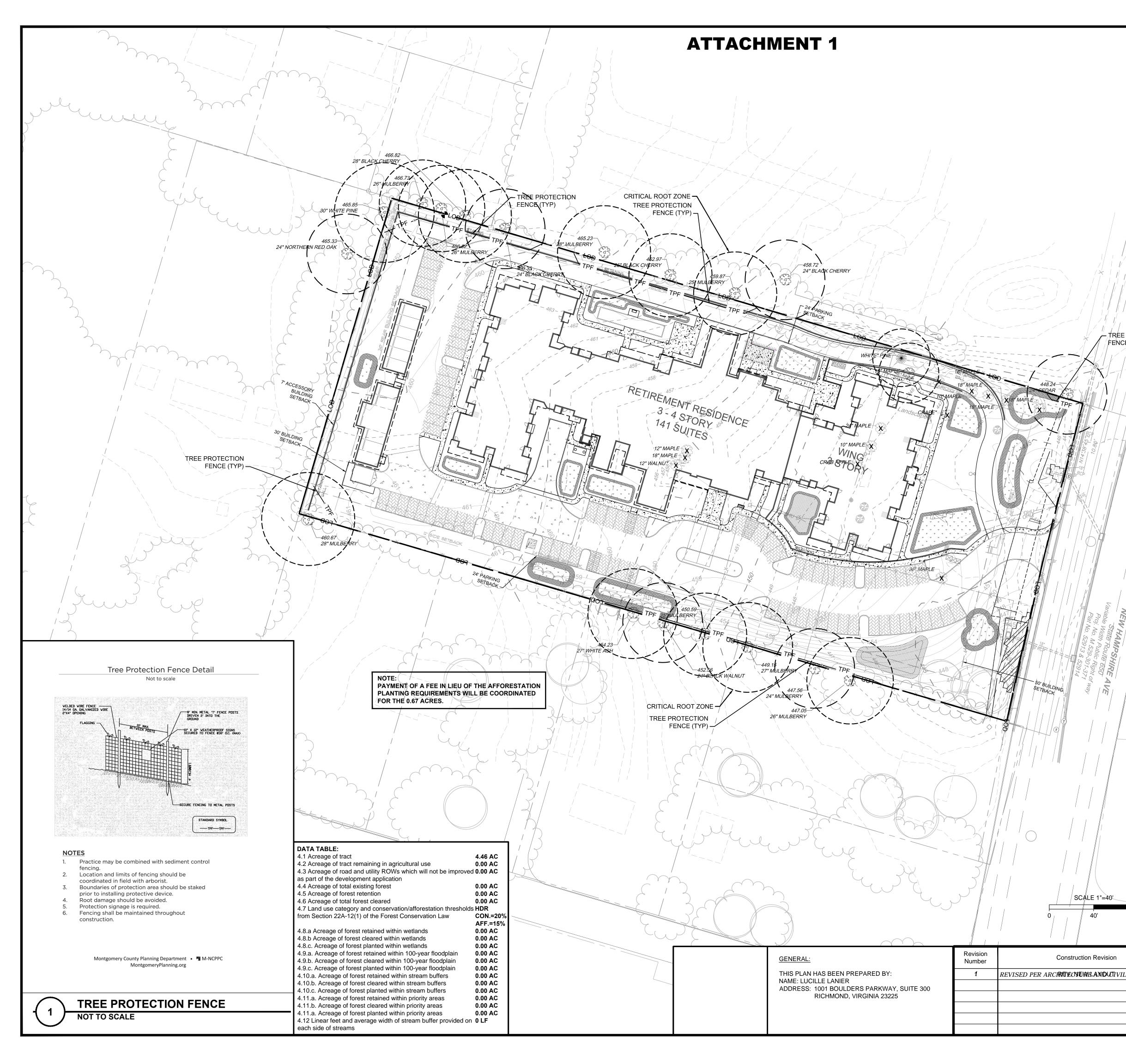
Staff recommends that the variance be granted.

CONCLUSION

Staff concludes that the proposed Preliminary Forest Conservation Plan meets the requirements of Chapter 22A Forest Conservation Law. Staff therefore recommends that the Planning Board approve the Preliminary Forest Conservation Plan and associated variance, with the above conditions.

Attachments

- 1. Preliminary Forest Conservation Plan
- 2. Variance request
- 3. Letter from County Arborist



L

13716 New Hampshire Ave SITE Copley L - Midland Rd Mimosa Canyon Rd VILLE E Randolog, VICINITY MAP SCALE 1" = 2,000' FOREST CONSERVATION WORKSHEET Silver Springs Retirement Residence NET TRACT AREA: A. Total tract area .. 4.46 0.00 B. Land dedication acres (parks, county facility, etc.) ... 0.00 C. Land dedication for roads or utilities (not being constructed by this plan) ... 0.00 D. Area to remain in commercial agricultural production/use ... 0.00 E. Other deductions (specify) TREE PROTECTION 4.46 . Net Tract Area . FENCE (TYP) LAND USE CATEGORY: (from Trees Technical Manual) Input the number "1" under the appropriate land use, limit to only one entry. 0 0.67 G. Afforestation Threshold . 15% x F = 0.89 H. Conservation Threshold ... 20% x F = EXISTING FOREST COVER: 0.00 . Existing forest cover 0.00 J. Area of forest above afforestation threshold . 0.00 K. Area of forest above conservation threshold= BREAK EVEN POINT: 0.00 ... Forest retention above threshold with no mitigation= 0.00 M. Clearing permitted without mitigation . PROPOSED FOREST CLEARING: 0.00 N. Total area of forest to be cleared . 0.00 O. Total area of forest to be retained . PLANTING REQUIREMENTS: 0.00 P. Reforestation for clearing above conservation threshold= 0.00 Q. Reforestation for clearing below conservation threshold= 0.00 R. Credit for retention above conservation threshold= 0.00 S. Total reforestation required . 0.67 Total afforestation required .. 0.00 U. Credit for landscaping (may not exceed 20% of "S")= 0.67 V. Total reforestation and afforestation required = PRELIMINARY FOREST CONSERVATION PLAN NARRATIVE: IN CONFORMANCE WITH THE FOREST CONSERVATION LAW AND GUIDELINES SET FORTH IN THE TREES TECHNICAL MANUAL, THIS PRELIMINARY FOREST CONSERVATION PLAN APPROPRIATELY OUTLINES THE INTENTIONS FOR PROVIDING REFORESTING/AFFORESTING PER THE RESULTS OF THE WORKSHEET ABOVE. THE EXISTING ADJACENT WOODLAND AREAS AND INDIVIDUAL TREES TO BE PRESERVED ON AND IMMEDIATELY OFF SITE WILL BE PROTECTED BY THE APPROPRIATE TREE PROTECTION MEASURES. THE RESULTS OF THE FOREST CONSERVATION WORKSHEET INDICATE THE NEED FOR 0.67 ACRES OF AFFORESTATION. DUE TO THE NATURE OF THE SITE PLAN AND THE DEVELOPMENT FOOTPRINT, ACHIEVING THIS REQUIREMENT ON SITE WILL BE EXTREMELY DIFFICULT. A TREE VARIANCE REQUEST HAS BEEN FILED IN CONJUNCTION WITH THE SUBMISSION OF THIS PRELIMINARY FOREST CONSERVATION PLAN. NOTE: PAYMENT OF A FEE IN LIEU OF THE AFFORESTATION PLANTING REQUIREMENTS WILL BE COORDINATED FOR THE 0.67 ACRES. PRELIMINARY FOREST CONSERVATION PLAN PARCEL 505 SCALE 1"=40' SILVER SPRING RETIREMENT RESIDENCE 40' L.32506 F.409 5TH ELECTION DISTRICT - MONTGOMERY COUNTY - MARYLAND Proj. Mgr Designer Revision 3150 Kettle Court SE leľ Date Salem, OR 97301 SWPTTel 503.399.1090

28/20/15

Fax 503.399.0565 20098 Ashbrook Place Suite 195 Ashburn, VA 20147 TIMMONS GROUP Tel 703.726.1342 YOUR VISION ACHIEVED THROUGH OURS.

Fax 703.726.1345

architecture

.....

www.timmons.com

Date Scale 10/20/2014 AS SHOWN Project No. Sheet 35741 "EXHIBIT Y

ATTACHMENT 2

April 28, 2015

Mr. Carlton Gilbert Maryland-National Capital Park and Planning Commission 8787 Georgia Avenue Silver Spring, MD 20910

Re: Forest Conservation Tree Variance Request (Hawthorn Retirement; Special Exception Application No. S-2882/NRI/FSD No. 420150440)

Dear Mr. Gilbert:

On behalf of our client, Hawthorn Development, LLC/Hawthorn Retirement Group, LLC, we are submitting this Tree Variance Request to comply with Natural Resources, Title 5, Section 5-1607 of the Maryland Annotated Code requiring an applicant to file for a variance to remove trees that have a diameter at breast height (DBH) of 30 inches or greater or are 75% of the diameter of the County champion for that species.

The project concerns an application for a domiciliary care residential facility at 13716 New Hampshire Avenue in the White Oak section of Silver Spring. This tree variance request is accompanying the review of the Special Exception application for this project and in anticipation of a future Preliminary Plan of Subdivision. As shown on the NRI/FSD and the Preliminary Forest Conservation Plan, a total of two (2) trees with 30 inches DBH or greater will be impacted by the redevelopment of the subject property. The subject site is 4.48 acres in size and is zoned R-200. The subject domiciliary care facility is allowed in the zone as a Special Exception use and is the subject of the pending Special Exception application. The subject site is primarily cleared and has no existing forest cover and consists primarily of lawn and pasture. The areas around the main residence have ornamental trees and various trees exist along the property lines. No threatened or endangered species were located during the NRI/FSD process. No County champion trees, State champion trees or trees champion sized exist within the site.

Of the significant trees on the site, two (2) trees have to be removed to accommodate the planned development. Table 1 lists the specimen tree as identified in the Forest Conservation Plan and provides the respective proposed impacts:

Tree No.	Species	Diameter	Field Condition	Disposition	CRZ Area (SF)	CRZ Impacts (SF)	CRZ Impacts (%)
2	Norway Maple	36"	Good, Some Scarring	Poor Form as Specimen and Scarring are not Desireable	9,161	9,161	100
12	White Pine	30"	Good	Unable to save due to grading constraints	6,632	2,031	30

TABLE 1

The assessment was performed by Timmons Group at the time of the field work for the NRI as a visual, at grade level inspection with no invasive, below grade or aerial inspections performed at the time. Decay or weakness may be hidden out of sight for large trees.

TREE NO. 2

Tree #2 is a Norway Maple, 36" diameter at breast height (DBH) in good/fair condition with some visual scarring on the main trunk. This tree is intended to be removed as a part of the development which is necessary to achieve the programmatic elements of the site in an orderly and logical arrangement. This tree is located where the future entrance to the site will be, making removal necessary. The critical root zone (CRZ) extends out 54' \pm from the base of the tree for a total critical root zone area of 9161 SF around the tree. The entire critical root zone area (100%) will be impacted with development.

TREE NO. 12

Tree #12 is a White Pine, 30" diameter at breast height (DBH) in good condition. This tree is intended to be removed as a part of the development which is necessary to achieve the programmatic elements of the site in an orderly and logical arrangement. This tree is located in close proximity to the limits of disturbance (LOD), making removal necessary. The critical root zone (CRZ) extends out $45' \pm$ from the base of the tree for a total critical root zone area of 6,632 SF around the tree. Approximately 2,031 SF (30%) of the critical root zone area will be impacted by grading.

JUSTIFICATION/NARRATIVE FOR TREE DISTURBANCE

The proposed domiciliary care facility will provide needed housing for seniors in this part of the County. It will consist of up to 150 suites generally within the footprint shown in the Special Exception application. The project is allowed through the Special Exception process in the subject zone. As shown on the Special Exception plan for the property, the development addresses the challenges of the site which includes required setbacks from New Hampshire Avenue, compatibility with adjoining properties and sensitive design consistent with residential uses in the area.

To grant the requested variance, the Planning Board must find that the request:

- Describes the special conditions peculiar to the property which would cause the unwarranted hardship;
- Describes how enforcement of these rules will deprive the land owner of rights commonly enjoyed by others in similar areas;
- 3. Verifies that state water quality standards will not be violated or that a measureable degradation in water quality will not occur as a result of the granting of the variance;
- 4. Provides any other information appropriate to support the request.

We submit the following rationale in support of the request for a Forest Conservation Tree Variance.

- 1. The requested tree variance is necessary for implementation of this project which has an approved NRI and is proceeding through the Special Exception and subdivision approval process. The White Oak Master Plan specifically recommends the incorporation of various types of housing for senior and handicapped individuals. The Special Exception application includes market information and other data to show a need for this type of housing in this area. The Master Plan notes that "a significant increase in the number of elderly residents is expected over the next 20 years" and encourages the location of elderly housing and elderly support services along bus routes and near shopping and public facilities. The subject site and the pending Special Exception application respond to this vision. The subject tree must be removed for the proposed residential building and access to it in a way that will accommodate necessary parking, access, stormwater management and landscaped areas. The subject tree is not part of a forest nor does it have any particular environmental significance. Once redeveloped, the property will be planted with appropriate landscaping consistent with its long term use.
- 2. Conditions related to this request are neither unique nor special to this project and instead are unavoidable consequences of the development process under the zoning applied through the Master Plan. The requested variance is based on plans being developed under the allowable Special Exception use for this zone consistent with the White Oak Master Plan. There is no existing forest. The majority of trees within the existing property are lawn trees planted as part of the Landscape Plan for the existing development.
- The Concept Stormwater Management Plan submitted with the Special Exception incorporates Environmental Site Design to the maximum extent practical able, according to the latest revision to Chapter 5 of the MDE Stormwater Management Design Manual. Water

quality treatment will be provided by approximately thirteen (13) micro bio-filter areas located in strategic areas of the property. The proposed ESD measures will treat a targeted rainfall of 1.8" that will return the developed site runoff characteristics back to woods in good condition. Therefore the removal of the specimen tree will not adversely affect water quality in any measurable way.

4. We believe the information provided above supports the granting of the tree variance request.

Sincerely,

Sont WILEY, TIMMOUS GARY

cc: Amy Lindsay Mark Lowen Bob Harris



DEPARTMENT OF ENVIRONMENTAL PROTECTION

Isiah Leggett County Executive Lisa Feldt *Director*

May 15, 2015

Casey Anderson, Chair Montgomery County Planning Board Maryland National Capital Park & Planning Commission 8787 Georgia Avenue Silver Spring, Maryland 20910

RE: Hawthorne Retirement, SP 2882, NRI/FSD application accepted on 9/4/2014

Dear Mr. Anderson:

All applications for a variance from the requirements of Chapter 22A of the County Code submitted after October 1, 2009 are subject to Section 22A-12(b)(3). Accordingly, given that the application for the above referenced request was submitted after that date and must comply with Chapter 22A, and the Montgomery County Planning Department ("Planning Department") has completed all review required under applicable law, I am providing the following recommendation pertaining to this request for a variance.

Section 22A-21(d) of the Forest Conservation Law states that a variance must not be granted if granting the request:

- 1. Will confer on the applicant a special privilege that would be denied to other applicants;
- 2. Is based on conditions or circumstances which are the result of the actions by the applicant;
- 3. Arises from a condition relating to land or building use, either permitted or nonconforming, on a neighboring property; or
- 4. Will violate State water quality standards or cause measurable degradation in water quality.

Applying the above conditions to the plan submitted by the applicant, I make the following findings as the result of my review:

- 1. The granting of a variance in this case would not confer a special privilege on this applicant that would be denied other applicants as long as the same criteria are applied in each case. Therefore, the variance <u>can be granted</u> under this criterion.
- 2. Based on a discussion on March 19, 2010 between representatives of the County, the Planning Department, and the Maryland Department of Natural Resources Forest Service, the disturbance of trees, or other vegetation, as a result of development activity is not, in and of itself, interpreted as a condition or circumstance that is the result of the actions by the applicant. Therefore, the

255 Rockville Pike, Suite 120 • Rockville, Maryland 20850 • 240-777-7770 • 240-777-7765 FAX www.montgomerycountymd.gov/dep



variance <u>can be granted</u> under this criterion, as long as appropriate mitigation is provided for the resources disturbed.

- 3. The disturbance of trees, or other vegetation, by the applicant does not arise from a condition relating to land or building use, either permitted or nonconforming, on a neighboring property. Therefore, the variance <u>can be granted</u> under this criterion.
- 4. The disturbance of trees, or other vegetation, by the applicant will not result in a violation of State water quality standards or cause measurable degradation in water quality. Therefore, the variance <u>can be granted</u> under this criterion.

Therefore, I recommend a finding by the Planning Board that this applicant qualifies for a variance conditioned upon the applicant mitigating for the loss of resources due to removal or disturbance to trees, and other vegetation, subject to the law based on the limits of disturbance (LOD) recommended during the review by the Planning Department. In the case of removal, the entire area of the critical root zone (CRZ) should be included in mitigation calculations regardless of the location of the CRZ (i.e., even that portion of the CRZ located on an adjacent property). When trees are disturbed, any area within the CRZ where the roots are severed, compacted, etc., such that the roots are not functioning as they were before the disturbance must be mitigated. Exceptions should not be allowed for trees in poor or hazardous condition because the loss of CRZ eliminates the future potential of the area to support a tree or provide stormwater management. Tree protection techniques implemented according to industry standards, such as trimming branches or installing temporary mulch mats to limit soil compaction during construction without permanently reducing the critical root zone, are acceptable mitigation to limit disturbance. Techniques such as root pruning should be used to improve survival rates of impacted trees but they should not be considered mitigation for the permanent loss of critical root zone. I recommend requiring mitigation based on the number of square feet of the critical root zone lost or disturbed. The mitigation can be met using any currently acceptable method under Chapter 22A of the Montgomery County Code.

In the event that minor revisions to the impacts to trees subject to variance provisions are approved by the Planning Department, the mitigation requirements outlined above should apply to the removal or disturbance to the CRZ of all trees subject to the law as a result of the revised LOD.

If you have any questions, please do not hesitate to contact me directly.

Sincerely,

- Ville

Laura Miller County Arborist

cc: Amy Lindsey, Senior Planner