DPA-06-01 WOODMONT VIEW



Map compiled on January 17, 2006 at 3:41 PM | Site located on base sheet no - 210NW05

The planimetric, property, and topographic information shown on this map is based on copyrighted Map Products from the Montgomery County Department of Park and Planning of the Maryland -National Capital Park and Planning Commission, and may not be copied or reproduced without written permission from M-NCPPC.

Property lines are compiled by adjusting the property lines to topography created from aerial photography and should not be interpreted as actual field surveys. Planimetric features were compiled from 1:14400 scale aerial photography using stereo photogrammetric methods. This map is created from a variety of data sources, and may not reflect the most current conditions in any one location and may not be completely accurate or up to date. All map features are approximately within five feet of their true location. This map may not be the same as a map of the same area plotted at an earlier time as the data is continuously updated. Use of this map, other than for general planning purposes is not recommended. Copyright 1998

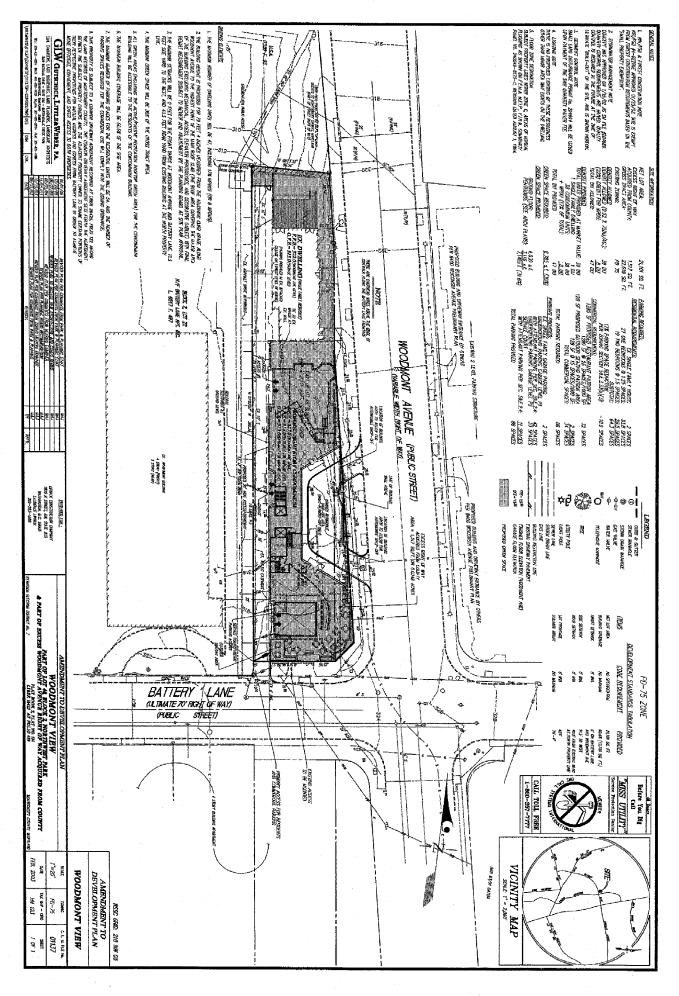


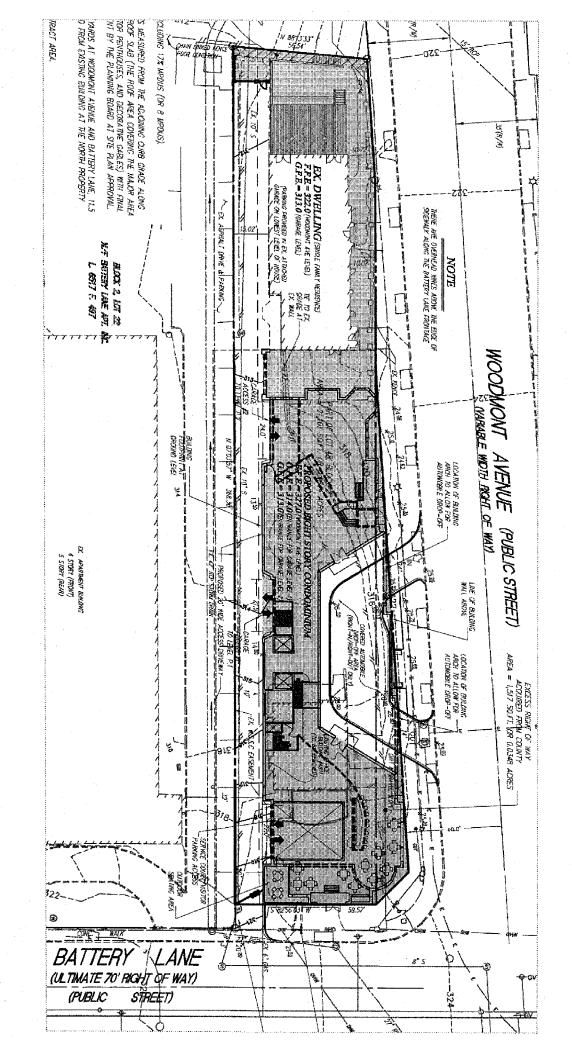


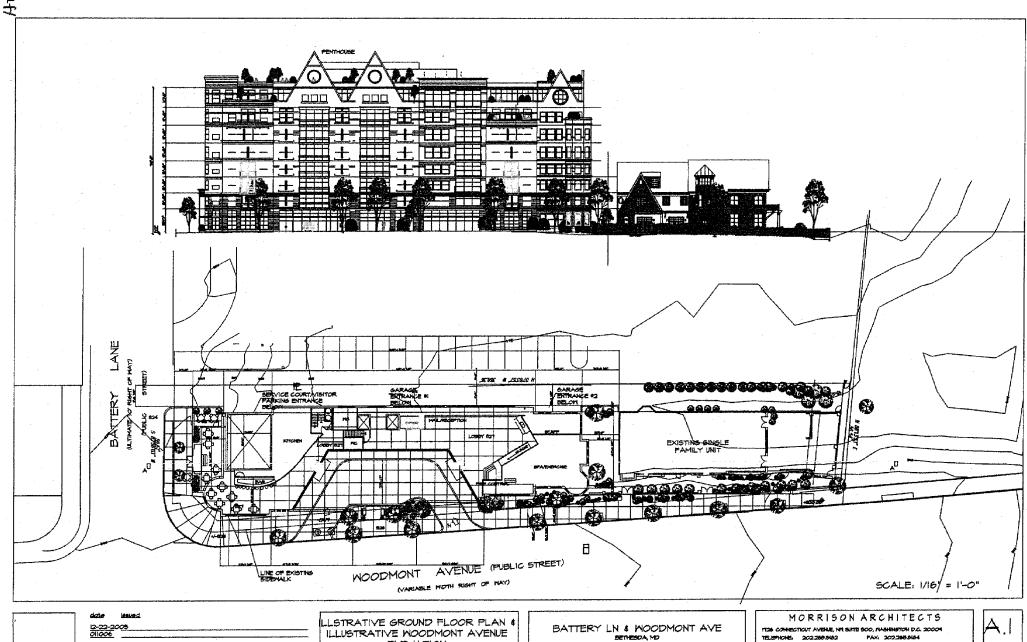
1 inch = 400 feet 1:4800



8787 Georgia Avenue - Silver Spring, Maryland 2091 0-3760



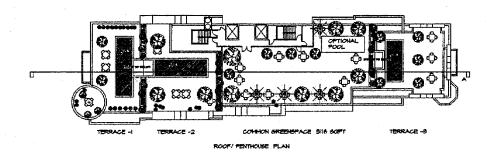


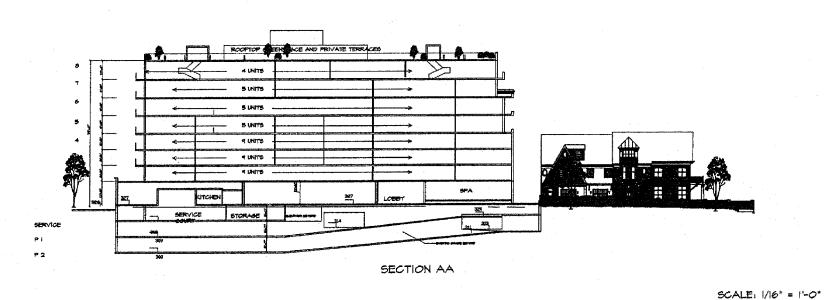


ELEVATION

FAX: 202,298,8184

TELEPHONE, 202.268.862 FAX: 201 E-HAIL NELCONSHIPPRISON ARCHITECTS.COM





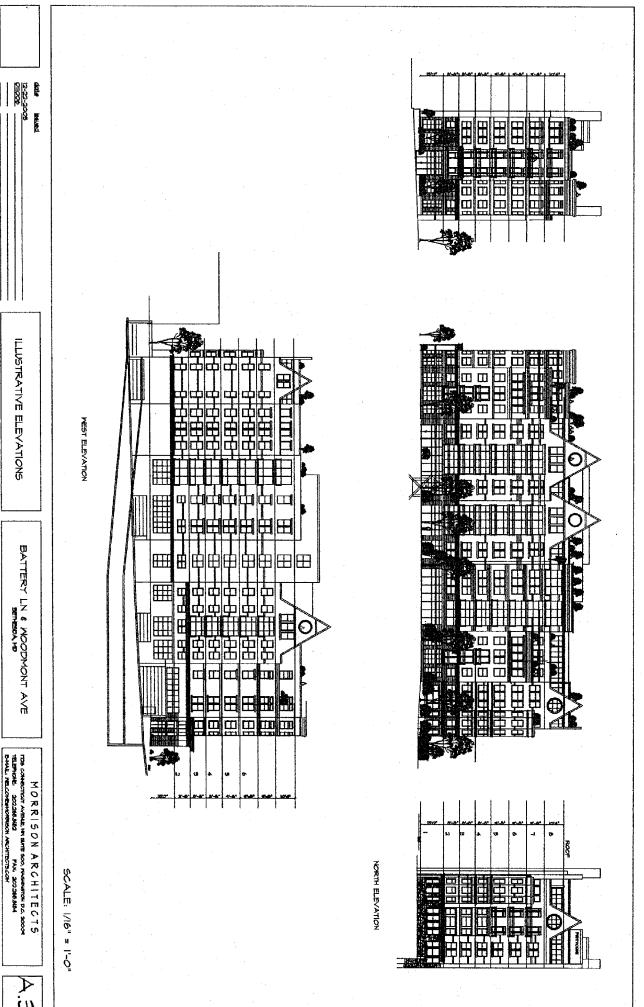
9-22-2005 ILLUSTRATIVE SECTION AND ROOF PLAN

BATTERY LN & WOODMONT AVE

MORRISON ARCHITECTS

F126 CONNECTICUT AVENUE NH BUITE 500, MASHINGTON D.C. 20009 TELEPHONE: 202-265-8102 PAX: 202-265-8164 E-HALL MELCOMERNORMOON ARCHITECTS.COM





Q U

SN T TYPICAL FLOOR PLAN - FLOORS 5,6,7 D TIND E L

2-22-2005

ILLUSTRATIVE FLOOR PLAN

BATTERY LN & MOODMONT AVE

TELEPHONE: 202368882 PAX: 202368864
E-HALL PELCHESHORRIBON ARCHITECTS.COM MORRISON ARCHITECTS

SCALE: 3/32" = |'-0"

