WELCOME TOOUR NEGHBORHOOD GREENWAY.

Montgomery Planning

Meighborhood Greenways



Bicycle Master Plan Definition

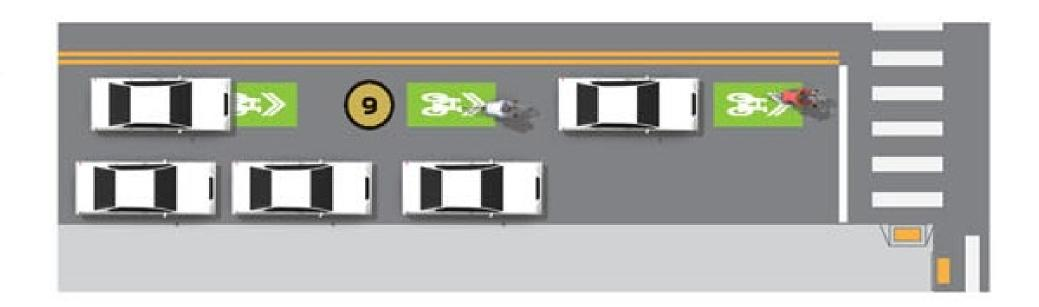
Neighborhood greenways are streets with low motorized traffic volumes and speeds, designed and designated to give walking and bicycling priority. They use signs, pavement markings and speed and volume management measures to discourage through trips by motor vehicles and create safe, convenient crossings of busy arterial streets.



Roadway Marking


Priority Shared Lane Markings

Color may be used to enhance the visibility of the shared lane marking and to further encourage desired lane positioning.¹¹³



Green-color for higher visibility and ideal cycling lane position in the roadway

Other Pavement Markings





Traffic Calming

Traffic Calming with Signs



Lower Posted Speed Limits



Branded Signage for Reinforcement

Vertical Traffic Calming





Speed Humps


Raised Crosswalk



Horizontal Traffic Calming



Curb Extension at Mid-Block Crossing



Curb Extensions to Straighten a Challenging Intersection

Horizontal Traffic Calming






Roundabouts Chicanes

Traffic Diversions

Traffic Diversions







Partial Closure

Traffic Diversions



Full Closure

Enhanced Crossings

Enhanced Crossings



Pedestrian Hybrid Beacons



Push Buttons

Enhanced Crossings



Offset Crossings

Bike Boxes with Lead-In Bike Lanes



Branding

Signs






Signs





Public Art





Public Art



